




149 NEW STATE ROAD ACROSS THE SAND DUNES, PROVINCETOWN, CAPE COD, MASS.







162 HIGHLAND LIGHT, NORTH TRURO, CAPE COD, MASS.















17 MEMORIAL BAS RELIEF OF "SIGNING THE COMPACT" AT PROVINCETOWN, CAPE COD, MASS. NOV. 11, 1620



HIGHLAND LIGHT AND WIRELESS STATION, NORTH TRURO, CAPE COD, MASS.




ST. PETER'S R.C. CHURCH AND PARSONAGE, PROVINCETOWN, MASS.



51 THE FIRST LANDING PLACE OF THE PILGRIMS, NOV. 11, 1620. O. S. PROVINCETOWN, CAPE COD, MASS.



65 SCHOOL OF ARTISTS ON BEACH AT PROVINCETOWN, CAPE COD, MASS.





ROUTE 6 (North Shore) Sagamore to Barnstable 13.5; to Yarmouth 4; to Brewster 10; to Orleans 5.5; to Provincetown 28.6



ROUTE 28 (South Shore) Buzzards Bay to Falmouth 16; to Hyannis 24; to Harwichport 12; to Chatham 7; to Orleans 9

COPY


Provincetown Art Museum, Provincetown, Mass.



ALONG THE SHORE, PROVINCETOWN, MASS.





STATE HIGHWAY ALONG THE CAPE COD CANAL, MASS.



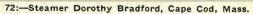
WOOD END LIGHT-HOUSE, PROVINCETOWN, MASS.




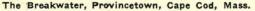














Wood End Light and Life Saving Station in the distance.


Mackerel Fishing Fleet making ready for the season, Provincetown, Cape Cod, Mass.














3459 Pilgrim Memorial Monument, Provincetown, Mass.





975 Commercial Street and Provincetown Advocate Building, Provincetown, Mass.





At the Tip End of Cape Cod.

New York-Boston Boat Passing Thru Cape Cod Canal.




Photo by Fred Small.